


# Rethinking the Meaning of Data for Integrated Science Problem Solving

Dalia E. Varanka



## Introduction

 A vision of moving from compartmentalized databases to offering scientists a rich array of data for complex problem solving

 An example of semantic ambiguity hindering effective analysis and a possible type of solution



## **Disciplines**

## **Strategies**

- Geology
- Water Resources
- Biology
- Mapping

- Energy, Minerals, and Environmental Health
- Water
- Ecosystems
- Climate and Land Use Change
- Core Science Systems
- Natural Hazards



## Examples of USGS Datasets

	Geometry/ Format	Attribution/ Scaling	URL
National Hydrography Dataset (NHD)	Vector	Discrete/nominal	http://viewer.nationalmap.gov/viewer/nhd.html?p=nhd
National Transportation Dataset	Vector; tables	Discrete/nominal	http://viewer.nationalmap.gov/viewer/
1	,		http://gisdata.usgs.net/website/MRLC/viewer.htm
National Boundaries Dataset	Vector	Discrete/nominal	http://viewer.nationalmap.gov/viewer/
National Structures Dataset	Vector	Discrete/nominal	http://viewer.nationalmap.gov/viewer/
Geographic Names Information System (GNIS)	Vector	Discrete/nominal	http://geonames.usgs.gov/domestic/download_data.htm
National Elevation Dataset (NED)	Raster	Continuous/ratio	http://viewer.nationalmap.gov/viewer/
, ,			http://seamless.usgs.gov/website/seamless/viewer.htm
National Digital Orthophotos	Raster	Continuous/	http://www.ndop.gov/data.html; http://viewer.nationalmap.gov/viewer/
		interval	http://gisdata.usgs.net/website/MRLC/viewer.htm
National Land Cover Dataset (NLCD)	Raster	Discrete/nominal	http://viewer.nationalmap.gov/viewer/
			http://gisdata.usgs.net/website/MRLC/viewer.htm
Global Land Cover Dataset	Raster	Discrete/nominal	http://landcover.usgs.gov/landcoverdata.php
LiDAR	Point	Continuous/ratio	http://viewer.nationalmap.gov/viewer/
Satellite images	Raster	Continuous/interval	http://edcsns17.cr.usgs.gov/NewEarthExplorer/; http://glovis.usgs.gov/
Hazards (Earthquakes, Volcanoes)	Graphics	Multiple forms	http://earthquake.usgs.gov/hazards/; http://volcanoes.usgs.gov/activity/status.php
Minerals	Vector; text	Discrete/nominal	http://mrdata.usgs.gov/; http://tin.er.usgs.gov/mrds/
			http://tin.er.usgs.gov/geochem/; http://crustal.usgs.gov/geophysics/index.html
Energy	Vector; databases	Multiple forms	http://energy.usgs.gov/search.html
Landscapes and Coasts	Reports	Discrete/nominal	http://geochange.er.usgs.gov/info/holdings.html
Astrogeology	Databases	Discrete/nominal	http://astrogeology.usgs.gov/DataAndInformation/
Geologic Map Database	Vector; maps; text	Discrete/nominal	http://ngmdb.usgs.gov/
Geologic Data Digital Data Series	Maps; tables	Discrete/nominal	http://pubs.usgs.gov/dds/dds-060/
National Water Information System	Graphics; tables	Continuous/ratio	http://wdr.water.usgs.gov/nwisgmap/
Floods and High Flow	Graphics; tables	Continuous/ratio	http://waterwatch.usgs.gov/new/index.php?id=ww
Drought	Graphics; tables	Continuous/ratio	http://waterwatch.usgs.gov/new/index.php?id=ww
Monthly Stream Flow	Graphics; tables	Continuous/ratio	http://waterwatch.usgs.gov/new/index.php?id=ww
Ground Water	Vector; tables;	Continuous/ratio	http://waterdata.usgs.gov/nwis/gw/; http://groundwaterwatch.usgs.gov/
Water Quality	Graphics	Continuous/ratio	http://waterdata.usgs.gov/nwis/qw/; http://waterwatch.usgs.gov/wqwatch/
National Biological Information Infra- structure (NBII)	Graphics; vector; geodatabases	Multiple forms	http://www.nbii.gov/portal/server.pt/community/nbii_home/236
Vegetation Characterization	Vector; databases	Multiple forms	http://biology.usgs.gov/npsveg/
Wildlife	Vector; text;video	Multiple forms	http://www.nwhc.usgs.gov/
Invasive Species	Vector; databases; graphics, image	Multiple forms	http://www.nbii.gov/portal/server.pt/community/invasive_species/221

## The Challenge

- Structure dizzying array of relational table data model designs
- Semantics data representations rooted in 'local' needs
- Volume redundancy of data value
- Access
  - Physical / technical obstructions to data acquisition
  - Lack of models capturing human expertise



## **USGS** Community for Data Integration

#### A Semantic Web system that:

- Acquires data from currently remote data sources
- Provides a single point of access to data
- Combines data into a single data set for download

#### **USGS** databases

- USGS fisheries records / State fisheries records
- Hydrography
- Geochemical resources



## **National Hydrography Dataset (NHD)**

- Unite information from separate database/metadata/user sources
- Decrease redundancy by modeling certain attributes for reuse
- Create flexible models representing a variety of semantics



# 'Type' Attribute in GIS

Feature Type	FCode	Description
PIPELINE	42800	feature type only: no attributes
PIPELINE	42801	Pipeline Type: aqueduct; Relationship to Surface: at or near
PIPELINE	42802	Pipeline Type: aqueduct; Relationship to Surface: elevated
PIPELINE	42803	Pipeline Type: aqueduct; Relationship to Surface: underground
PIPELINE	42804	Pipeline Type: aqueduct; Relationship to Surface: underwater
PIPELINE	42805	Pipeline Type: general; Relationship to Surface: at or near
PIPELINE	42806	Pipeline Type: general; Relationship to Surface: elevated
PIPELINE	42807	Pipeline Type: general; Relationship to Surface: underground
PIPELINE	42808	Pipeline Type: general; Relationship to Surface: underwater
PIPELINE	42809	Pipeline Type: penstock; Relationship to Surface: at or near
PIPELINE	42810	Pipeline Type: penstock; Relationship to Surface: elevated
PIPELINE	42811	Pipeline Type: penstock; Relationship to Surface: underground
PIPELINE	42812	Pipeline Type: penstock; Relationship to Surface: underwater
PIPELINE	42813	Pipeline Type: siphon; Relationship to Surface: unspecified
PIPELINE	42814	Pipeline Type: general
PIPELINE	42815	Pipeline Type: penstock
PIPELINE	42816	Pipeline Type: aqueduct

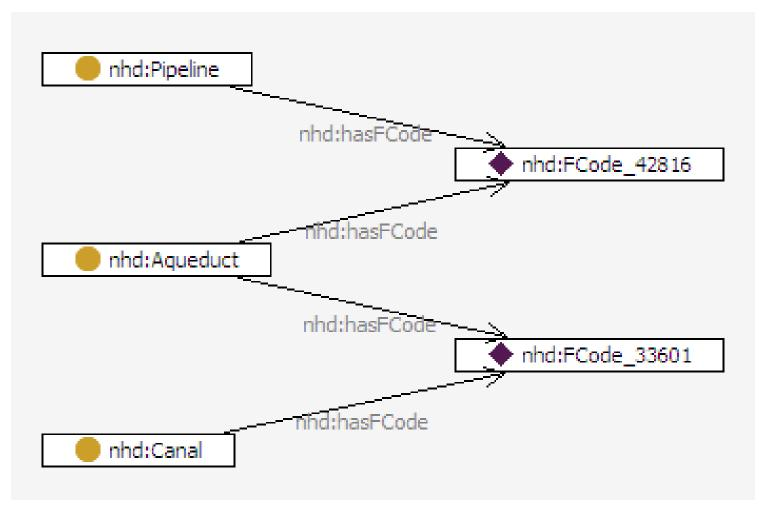


# Feature Type 'Canal'

Feature Type	FCode	Description
CANAL/DITCH	33600	feature type only: no attributes
CANAL/DITCH	33601	Canal/Ditch Type: aqueduct
CANAL/DITCH	33603	Canal/Ditch Type: stormwater



## **Conceptual Diagram**





## **Semantics**

Is 'Aqueduct' an attribute?

Not as a noun; attributes are characteristics or qualities. An aqueduct could be attributed (verb) to a pipeline.

Is 'Aqueduct' a subclass (a member of a set) of 'Pipeline' or 'Canal?'

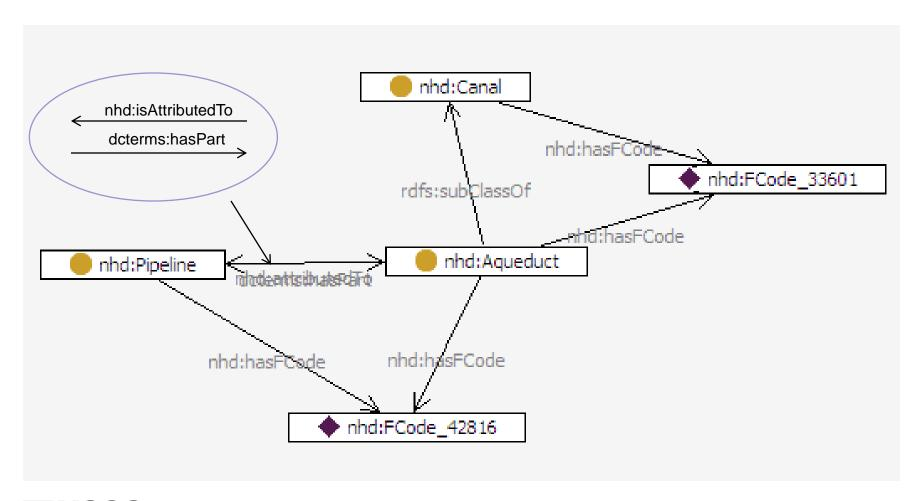
It could be a type of a pipeline or canal

Is 'Aqueduct' a part of a 'Pipeline' or 'Canal?'
It could be a feature along the pipeline or canal network

Can 'Aqueduct' be all of these?



# **Semantically Specific Model**





## **Summary**

Constrained data or fragmented specifications

Ontology of seamlessly integrated semantics

Sharper scientific focus

