



Exploiting Semantics of Web Services for Geospatial Data Fusion

Pedro Szekely, Craig A. Knoblock, Shubham Gupta, Mohsen Taheriyan, Bo Wu

University of Southern California





Introduction



- Decision makers have lots of data available
 - Satellite imagery
 - Street maps
 - Structured online sources (e.g., phone books)
 - Cyber data (e.g., domain registration sites)
 - Social network data (e.g., facebook)
- Difficult to fuse this information into an integrated view
 - Even harder to apply various reasoning techniques
- Our goal
 - An integration framework where users can interactively fuse geospatial and other types of data

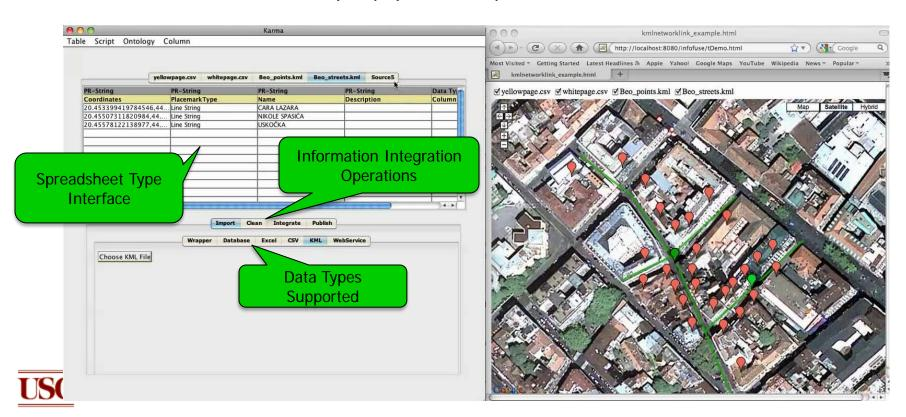




KARMA: A General Information Integration Tool



- Karma [R. Tuchinda, C. A. Knoblock, P. Szekely, Building mashups by demonstration, 2011]
- A fusion-by-example approach for extracting, modeling, cleaning and integrating geospatial sources
 - Does not require any programming or widget knowledge.
 - Focus on data, not on the process
 - Users specify fusion tasks by examples
 - Fusion results automatically displayed on a map

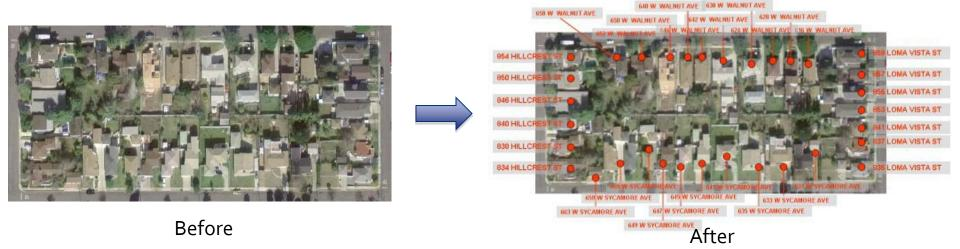




Motivating Example



 Problem: Identify the address associated with each building that can be identified in the satellite imagery



Solution:

- Step 1: Identify the street vector data, building locations and the phonebook data for the given area (data retrieval task)
- Step 2: Reasoning over the data to generate a mapping between the addresses and building locations (geospatial reasoning task)





Motivating Example (cont.)



Data Sources

Reasoning Services

Points
Locations of
buildings

Streets Labeled road network Yellow Pages
Businesses info
in area

White Pages
People info in
area

Find Closest Vector

Find the streets that each building could be located

[Building Coordinate, Street Name(s)]

Parse Address

Takes address and extracts street name and building number

[Street Name, Building Number]

Map Points to Addresses

Returns possible address of each building

[Coordinate, Building Number, St

How to integrate reasoning algorithms and services into Karma?





Karma's Approach



- Build a semantic model of reasoning services based on provided ontology
 - Data types of inputs and outputs, plus relationships between them
- Interactively invoke services using semantic model of sources and services
 - Which services can be invoked using available data?
 - Which sources can satisfy service inputs?
- Integrate outputs of service invocation with the other data



Data Cleaning

Source Modeling

Service Modeling

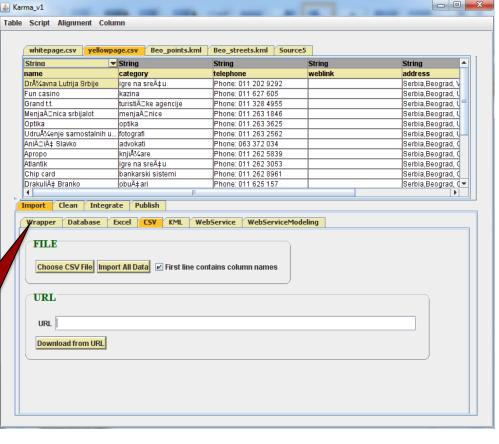
Data Fusion

Visualization

Importing Sources







Importing Sources

Data Cleaning

Source Modeling

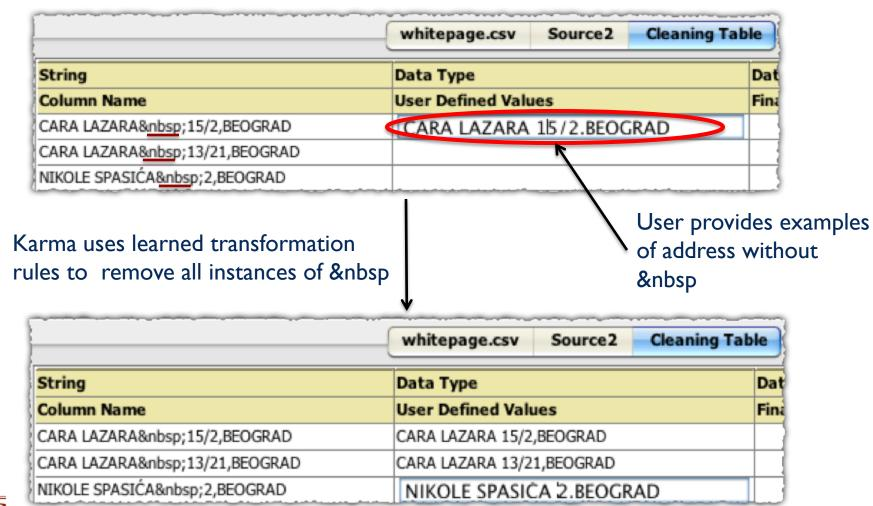
Service Modeling

Data Fusion

Visualization

Data Cleaning







Source Modeling



Data Fusion
Visualization

- Karma automatically builds models of data according to provided ontology
 - Models help user to process data and integrate them
- Identify the semantic types
 - Supervised machine learning technique (CRF Model)
 - A. Goel, C. A. Knoblock, K. Lerman, Using conditional random fields to exploit token structure and labels for accurate semantic annotation, 2011
- Identify relationships among the data columns
 - Find the minimal tree that connects the semantic types
 - C. A. Knoblock, P. Szekely, J. L. Ambite, S. Gupta, A. Goel, M. Muslea, K. Lerman, Interactively Mapping Data Sources into the Semantic Web, 2011



Data Cleaning

Source Modeling

Service Modeling

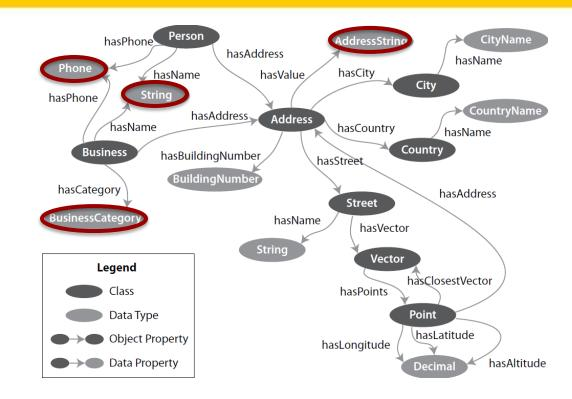
Data Fusion

Visualization

Modeling YellowPages Source



I. Karma uses CRF technique to assign labels to each data column



Semantic Types

String	BusinessCategory	AddressString	Phone	
name	category	address	telephone	
Državna Lutrija Srbije	igre na sreću	Serbia, Beograd, Vračar, Uskoč	. Phone: 011 202 9292	
Fun casino	kazina	Serbia,Beograd, Uskočka 4	Phone: 011 627 605	
Grand t.t.	turističke agencije	Serbia,Beograd, Uskočka 7	Phone: 011 328 4955	
Menjačnica srbijalot	menjačnice	Serbia,Beograd, Uskočka 4	Phone: 011 263 1846	



Importing Sources
Data Cleaning
Source Modeling
Service Modeling

Data Fusion

Visualization

Modeling YellowPages Source

hasPhone

Person

hasName

hasAddress

hasValue

hasCity

hasPhone



hasName

City

II. Karma selects the smallest tree that connects these

CountryName hasAddress **Address** hasName hasCountry hasName Country **Business** hasBuildingNumber hasStree semantic types and shows it at BuildingNumbe hasCategory hasAddress Street the top of the data worksheet. hasName hasVector Vector Legend hasClosestVector hasPoints Relationships Point Data Type hasLatitude Object Property between columns hasLongitude Data Property hasAltitude yellowpage.csv Source 2 Business (hasName) String (hasCategory) (hasAddress) Address (hasPhone) Phone BusinessCategory (hasValue) AddressString AddressString String BusinessCategory Phone address telephone name category Državna Lutrija Srbije Serbia, Beograd, Vračar, Uskoč... Phone: 011 202 9292 ligre na sreću Phone: 011 627 605 Fun casino kazina Serbia,Beograd, Uskočka 4 turističke agencije Grand t.t. Serbia,Beograd, Uskočka 7 Phone: 011 328 4955 Menjačnica srbijalot Serbia, Beograd, Uskočka 4 Phone: 011 263 1846 menjačnice



Modeling Web Services



Data Fusion

Visualization

- Semantic models of web services facilitate service invocation, discovery, and composition
- Karma allow the user to interactively build a model
 - User provides examples of service input and output
 - Modeling services can be done like data sources



Data Cleaning

Source Modeling

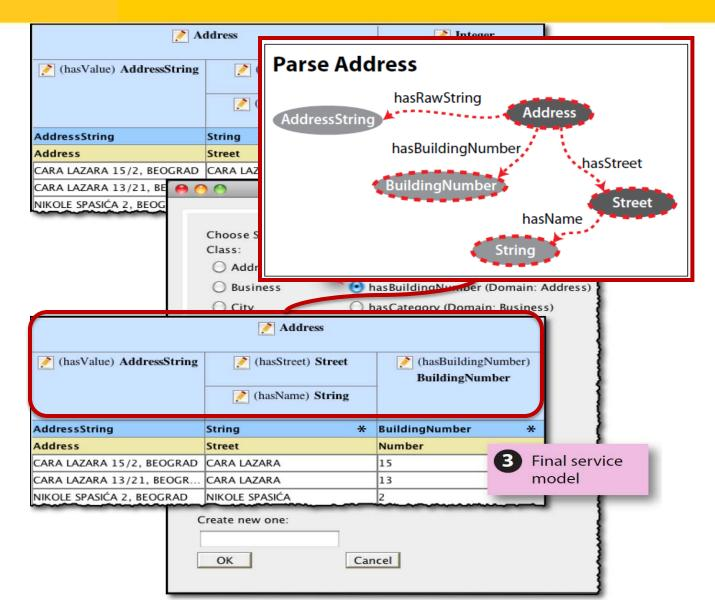
Service Modeling

Data Fusion

Visualization

Modeling of Parse Address Service in Karma







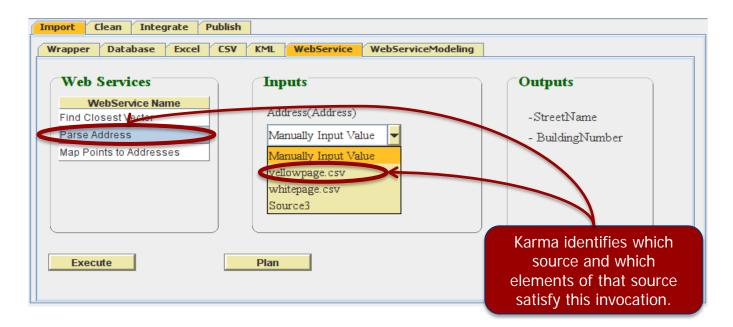
Importing Sources
Data Cleaning
Source Modeling
Service Modeling
Data Fusion

Data Fusion



Visualization

- Ability for users to interactively invoke services on other data sources
- Semantic models make it possible to:
 - Automatically determine which services apply to the available data
 - Perform automatic transformations on data to get it into the required format to apply a service
 - Automatically compose services and sources to generate required data





Data Cleaning

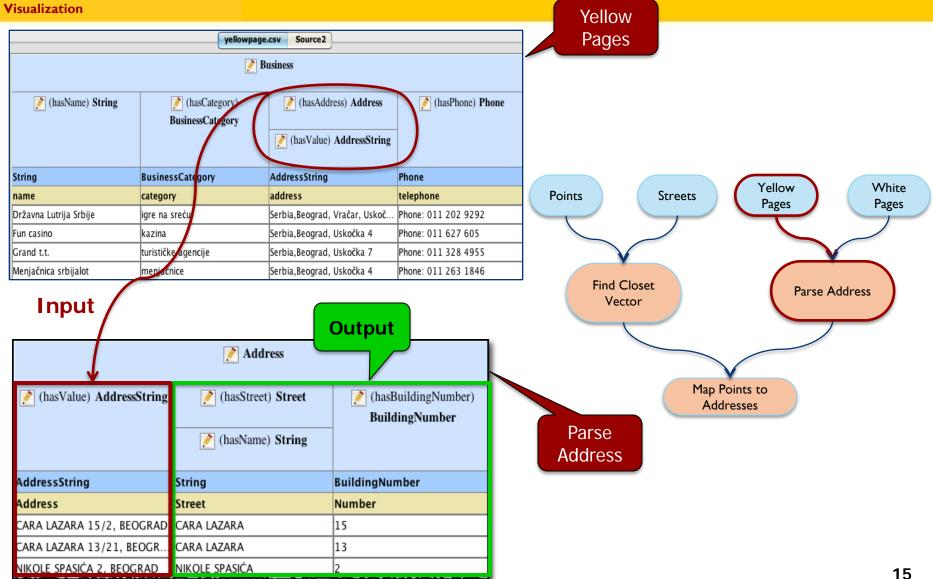
Source Modeling

Service Modeling

Data Fusion

Matching Sources and Services





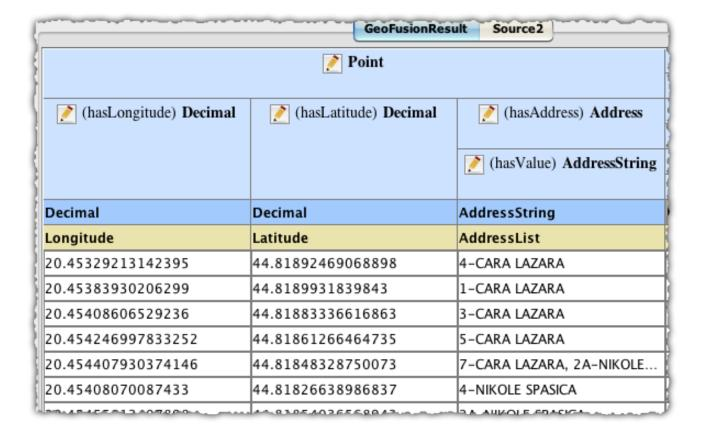
Importing Sources
Data Cleaning
Source Modeling
Service Modeling
Data Fusion

Visualization

Invocation Results



 Results of invocation are returned as another source that can be refined, integrated with other sources, visualized or published





Data Cleaning

Source Modeling

Service Modeling

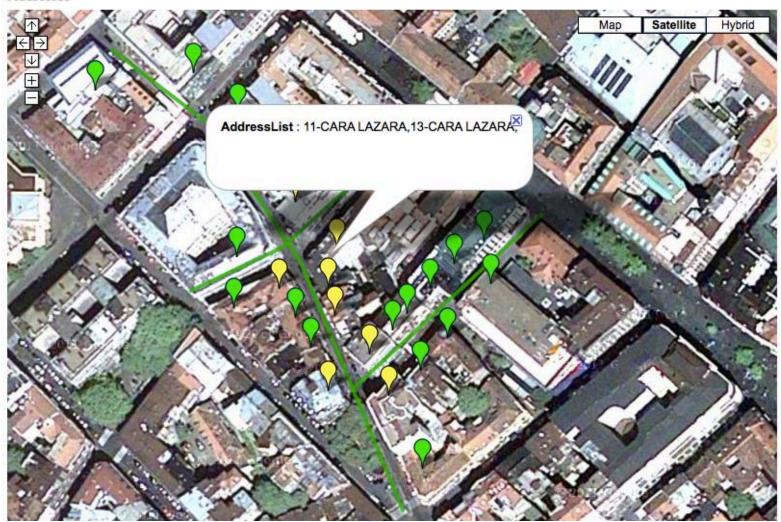
Data Fusion

Visualization

Visualize Final output



□ yellowpage.csv □ whitepage.csv ☑ Beo_streets.kml □ Beo_points.kml □ Find Closest vector ☑ Parse Address ☑ Map Points to Addresses





USC Viterbi School of Engineering

Related Work



- Exploit ontologies to attach semantics to geospatial services
 - [L. Di, et. al., 2006], [P. Yue, et. al., 2010]
 - User has to manually annotate the services according to an ontology like OWL-S
 - They model input and output types but not relationship among them
- Linked Open Services (LOS)
 - [B. Norton, R. Krummenacher, 2010]
 - Services that consume linked data as input and also return linked data as output
 - Use SPARQL to describe service inputs and outputs
 - Describing services might be easy for Linked Data community, but not for average Internet users
- Google Fusion Tables
 - [H. Gonzalez, A. Halevy, et al. 2010]
 - Import data from various source types and invoke web services
 - Allows advanced visualization
 - Integrating data from different sources is possible but without exploiting semantics





Discussion



- Karma allows users to quickly and easily dynamically fuse a wide variety of geospatial data sources
- Modeling geospatial services is a big step in geospatial data fusion
- Based on provided ontology, Karma semi-automatically builds a semantic model of reasoning services including both input/output datatypes and their relationships
- Semantic descriptions enable user to easily find the desired service and invoke it using available data sources





Future Work



- Applying the service modeling techniques to available REST web services
 - Create the service model just based on service invocation samples
- Answer queries like "Can I have the street names of the cities whose distance to Los Angeles is less than 50 miles?"
 - Automatically compose available web services using loaded data sources
- Publishing semantic description of web services in formats such as LOS





More Information



- More information available on Karma:
 - http://www.isi.edu/~knoblock

Contact:

- pszekely@isi.edu
- knoblock@isi.edu
- <u>shubhamg@isi.edu</u>
- mohsen@isi.edu
- bowu@isi.edu

Software:

 Software will be available as open source under the Apache license as soon as we complete the next version

